Borough Council of King's Lynn & West Norfolk

Planning Committee Monday, 6th January, 2025 at 9.30 am in the Assembly Room, Town Hall, Saturday Market Place, King's Lynn PE30 5DQ

Reports marked to follow on the Agenda and/or Supplementary Documents

1. **Presentation** (Pages 2 - 136)

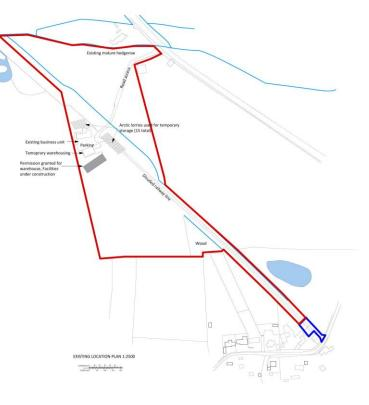
Contact Democratic Services Borough Council of King's Lynn and West Norfolk King's Court Chapel Street King's Lynn Norfolk PE30 1EX Tel: 01553 616394 Email: democratic.services@west-norfolk.gov.uk

Planning Committee 06 January 2025

N



21/02392/OM

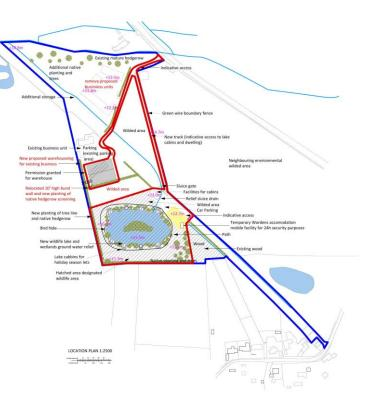




1:100 Metres 1 2 3 4 5	GENERAL All work to be carried out in accordance with the fluiding flegulations (1991) Including all current menisions, and, all current fifthist Standard Codes of Plactice. Information contabled on this drawing is confidential and may not be used for any purpose other than that for which the drawing is suggified without prior writem authority. All affects reserved.	Details: EXISTING	Ciert OAKLAND	Scale. PRINT A3
1:100 Feet 5 10 15 20 Do not scale from these drawings. Figured dimensions only to be taken. All dimensions to be verified on site prior to commencement of work.		Revision:	Drawing No. Date PL21/1 12/06/21	Page No. 1

21/02392/OM

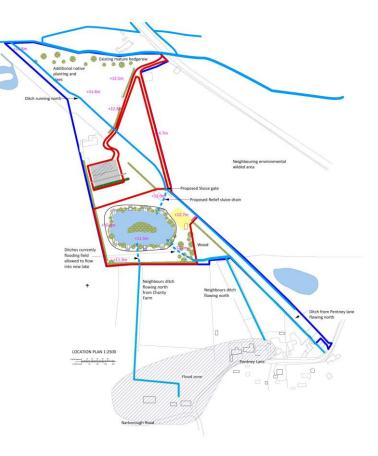
S





1:100 Metres 1 2 3 4 5	GENERAL All work to be carried out in accordance with the Building Regulations 1991 including all current revisions, and, all current British Standard	INDICATIVE PROPOSAL Chert			Scale. PRINT A3	
1:100 Feet 5 10 15 20 Do not scale from these drawings. Figured dimensions only to be taken. All dimensions to be verified on site prior to commencement of work.	Codes of Practice. Information contained on this drawing is confidential and may not be used for any purpose other than that for which the drawing is supplied without prior written authority. All rights reserved.	E-Business and warehouse alterations	Drawing No. PL21/2D	Date 15/11/22	Page No. 2	

21/02392/OM





1:100 Metres Suptralautophydaytaytaytaytaytaytaytaytaytaytaytaytayta	GENERAL All work to be carried out in accordance with the Building Regulations 1991 including all current revisions, and, all current British Standard	Ditches and connections OAKLAND			Scale. PRINT A3	
1:100 Feet 5 10 15 20 Do not scale from these drawings. Figured dimensions only to be taken.	Codes of Practice. Information contained on this drawing is confidential and may not be used for any purpose other than that for which the drawing is supplied without prior written authority. All rights meaned.	Series:	Drawing No. PL21/3D	Date 1/12/22	Page No. 3	

ი

Access onto A47





Slide No.7





Existing garden supply business

Existing garden supply business – temporary structure to left

21/02392/OM

envale AP

Slide No.11

Existing garden supply business – temporary structure to left, trailers to right

Existing garden supply business – trailers used for storage

1

ÍÈ

Sile

6

21/02392/OM

3



Existing garden supply business – existing bund to south of business

Slide

No.13



Existing garden supply business from the south standing on former railway line





Proposed new access to holiday site adjacent to CWS



Facing South - Proposed holiday site to right, CWS to left



Proposed holiday site

NOT THE PARTY OF

Slide No.19

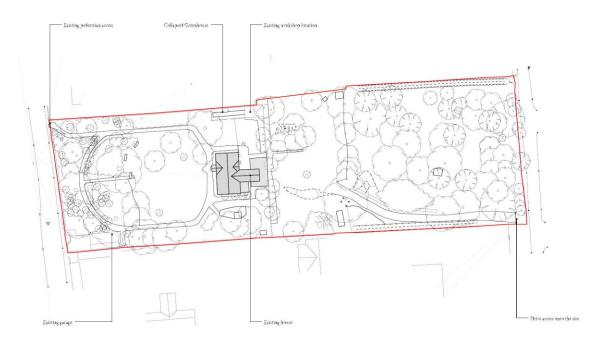
Proposed holiday site

Slide No.20

Proposed holiday site







Existing Site Plan Scale 1:500

Because our we have the do not use with generative at the set of the set of

PLANNING



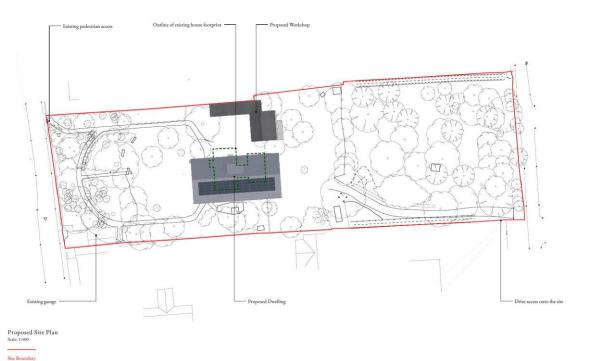
Slide

No.23

24

Borough Council of King's Lynn &

West Norfolk



Borough Council of King's Lynn & West Norfolk



Slide No.24



Slide No.25

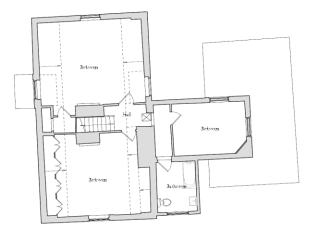
a

26

Borough Council of King's Lynn & West Norfolk



Slide No.27



Ĩ Existing First Floor Scale: 1:100



P.es. Date PLANNING

Project Liumher - 258 - Liavenby	Liene	nn		
Sheer Title Existing First Floor		apa		
Sheet Liumber_20 052_	rchietz	Ashworth Parkes Architects		
Scale	Date	Unit F / Dale's Brewery / Cambridge / CB1 2LJ /		
1:100 & A7	May 2024	01223 366522		
Drawn	Checkeri	office@whworthpwrkes.co.uk www.whworthpwrkes.co.uk		

28


Borough Council of King's Lynn &

West Norfolk

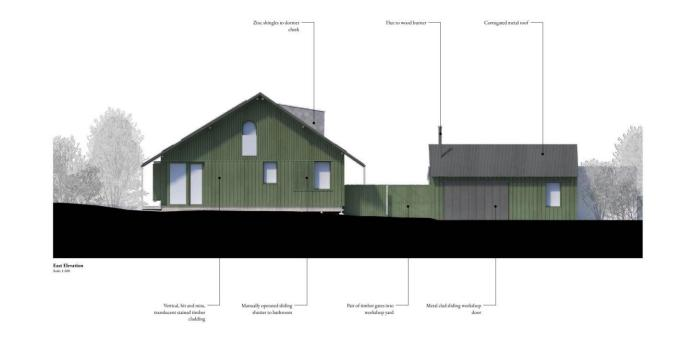
Cambridge / CB1 2LJ / osuk



Slide No.28



Slide No.29



Binchoise strate and hole where the strate of a hyperbolic strate and many second strategies are strategies and a sourcement. For example, where the sourcement is the strategies of the strategies distribution of the strategies distrategies distrategies distrategies distrategies Project Number - Name 298 - Navenby Res. Date Notis apa Sheet Title Proposed East Elevation Sheet Number_Revision 105_ Ashworth Parkes Architects Borough Council of King's Lynn & Unit F / Dale's Brewery / Cambridge / CB1 2LJ / Scale 1:100 @ A3 Date May 2024 01223 366522 PLANNING office@ashworthparkes.co.uk Checked Drawn West Norfolk www.ashworthparkes.co.uk

Slide No.30



Checked

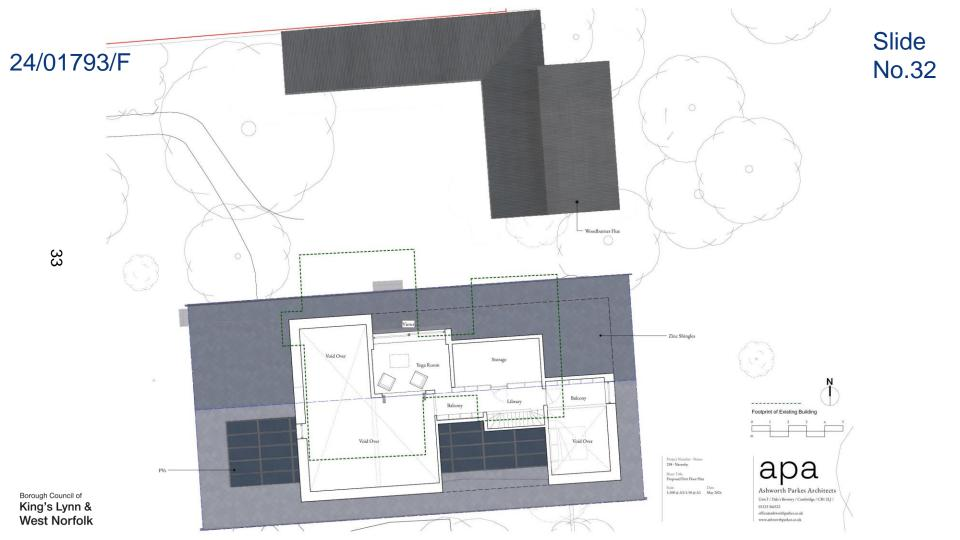
www.ashworthparkes.co.uk

Drawn

Borough Council of King's Lynn &

West Norfolk





office@ashworthparkes.co.uk

www.ashworthparkes.co.uk

Checked

Drawn

24/01793/F



Borough Council of King's Lynn & West Norfolk

PLANNING





Slide No.35



Project Humber - Hume 258 - Havenby P.es. Date 9 Sheer Thie Proposed South Elevation 2 Sheet Hughber_P evident 116_ Ashworth Parkes Architects Borough Council of King's Lynn & Unit F / Dale's Brewery / Cambridge / CB1 2LJ / Scale 1:109 @ A3 May 2024 01223 346522 PLANNING officepubsorthparkenousk Checked West Norfolk Drawn www.athworthparket.co.uk





























Slide No.45



Slide No.46



Slide

No.47



Slide No.48















Slide

No.53













下来国际制造业





















Slide

No.62

Speaker – Mr Dominic Edmonds











Slide

No.65

66







Slide

No.66



Slide

No.67

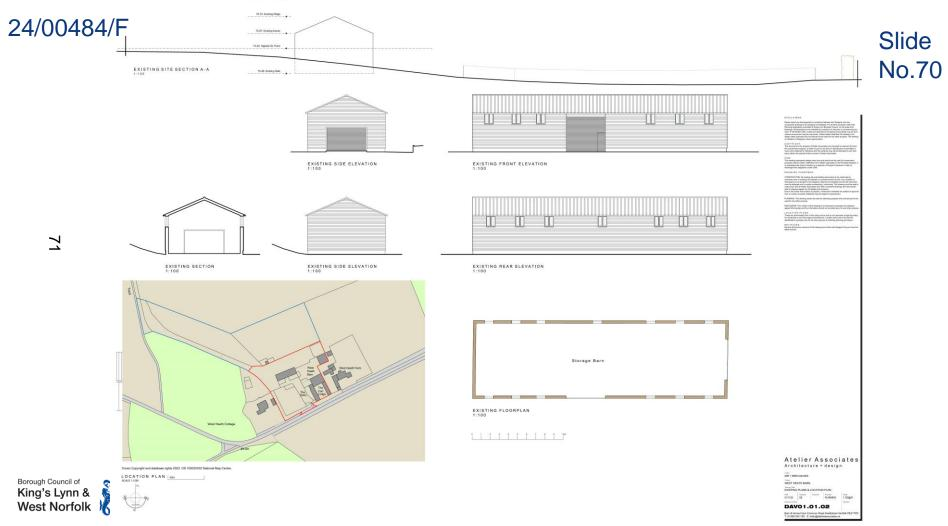




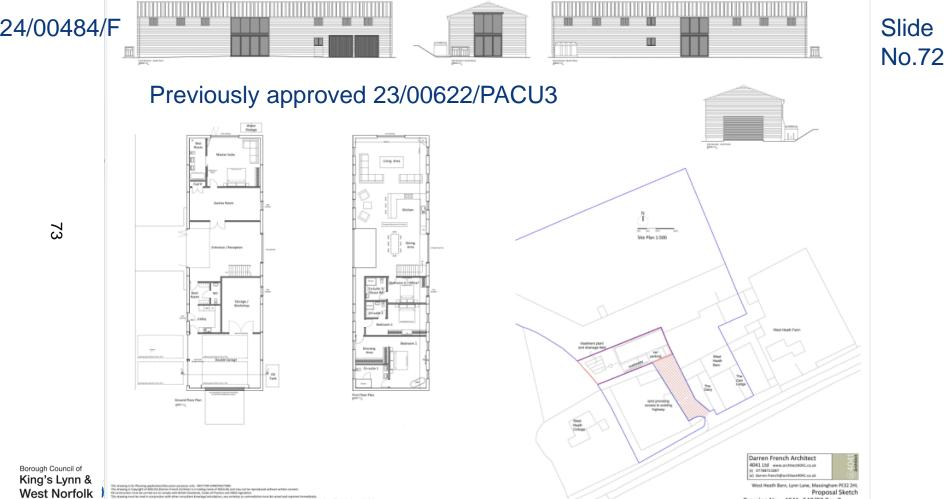
24/00484/F











Proposal Sketch

Drawing No.: 4041_340/02 Rev B alpaper

ca with report and current standar tractor prior to any works being car





75

Borough Council of King's Lynn & West Norfolk





77





View north looking at existing barn and West Heath Barn to the right.

24/00484/F



View west looking at existing barn and neighboring dwelling.







View east looking at existing barn and West Heath Barn and neighboring dwelling.

T THE PARTY OF





Slide

No.79

Borough Council of King's Lynn & West Norfolk





Slide

No.81











View north looking at existing barn and West Heath Barn to the right.





Slide No.84























Speaker – Mr Ash Gilman





Significant Impact to West Heath Cottage

Ash & Lucinda Gilman

^{24/00484/F} Kings Lynn & West Norfolk Planning Committee

Slide No.93

Impacts On West Heath Cottage

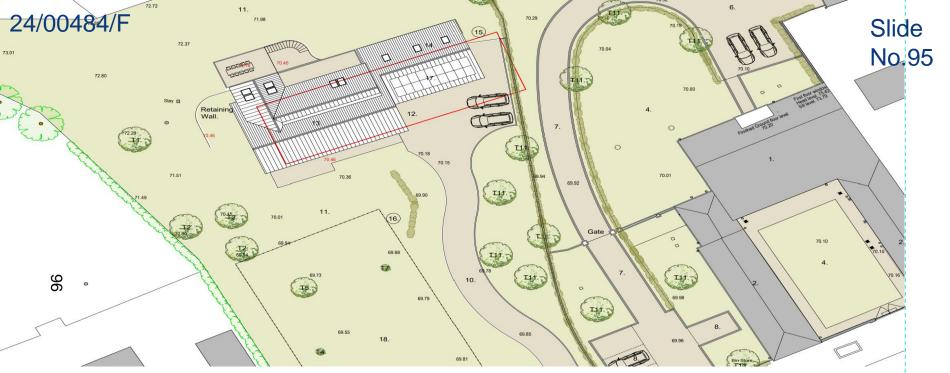


- 1. Intimidated & threatened by plans.
- 2. Original Farmhouse Existing farm buildings.
- 3. Existing farm buildings converted under class Q.
- 4. Financial cost; Privacy, peace & quiet taken away.
- 5. Planning Committee Setting a precedent?

Monday, January



"Invasion of privacy, peace & quiet"



"Adhere to existing barn footprint – multiple potential costs to Ash & Lucinda Gilman" 24/00484/FThe only family to be impacted personally & financially." "No genuine understanding, or respect of our position."

"Privacy & Peace" "Financial Cost £"



"Existing Footprint"

Slide

No.96







Thank you

"We all have a duty of care to preserve the fabric and character of the village, and our countryside at a national level. If we allow this extreme application to be approved over Class Q approval, a precedent will be set for any agricultural barns to be turned into houses, not in keeping with the land or original farm buildings." Slide No.97



Mrs Gill Davies Speaker



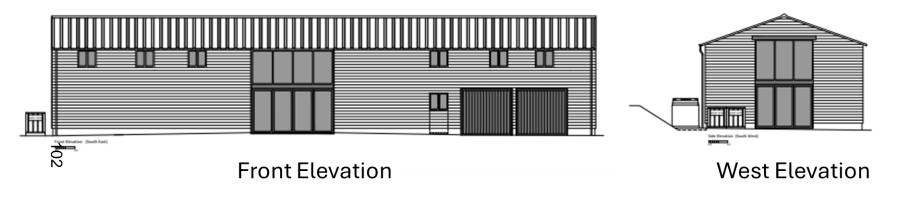
24/00484/F

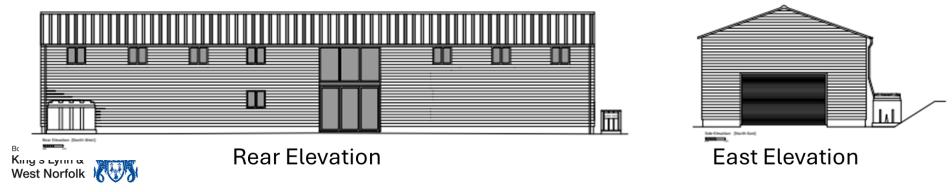






Class Q Design – West Heath Barn – Approved July 2023 24/00484/F No.101





24/00484/F

Countryside view looking north towards proposed dwelling

Slide No.102

24/00484/F

Slide No.103

Neighbouring property

to the east

Auroniuman Con

West Heath Cottage

Lynn Lane

Old Tractor Shed

-

Walter D

41

West Heath

Barn

1 Pages

ERY



View looking north towards proposed dwelling

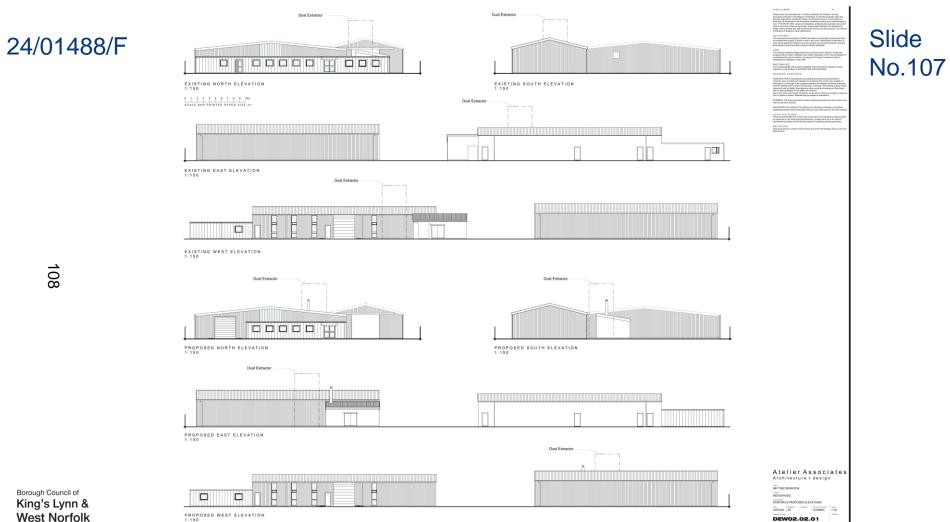
Slide

No.10

24/00484/F

24/01488/F





Borough Council of King's Lynn & West Norfolk

DEW02.02.01 am B Home Farm Common Road Snetti et: 01485 542 729 Erwalt: helio@utalier



Borough Council of King's Lynn & West Norfolk






Production Area

EXISTING FLOORPLAN 1:150







Atelier Associates Architecture + design

Bio-Mass Boiler

EXISTING & PROPOSED BIOMASS FLOORPLAN (Layout unchanged) 1:150

MR TOM DEWINTON REEVEWOOD EXISTING AND PROPOSED UNIT 1 FLOORFLANS 1000 28/06/2024 85 0000 PLANNING 1150

DEW02.02.03 Bam B Home Fam Common Road Snetter Tel: 01493 542 729 Ersat: helto@uterlenat

















Existing east side elevation.









Slide No.115

S.W.L. 7 TOTALE

TITAN .



Western side elevation and rear access.

and the



Slide

No.116







Borough Council of King's Lynn & West Norfolk





















Rear elevation of main existing building.





378410'9 2261 10,000 Km 12,000 Km 12

Borough Council of King's Lynn & West Norfolk Rear yard and containers with existing warehouse.

S'





Slide

No.122





24/01488/F

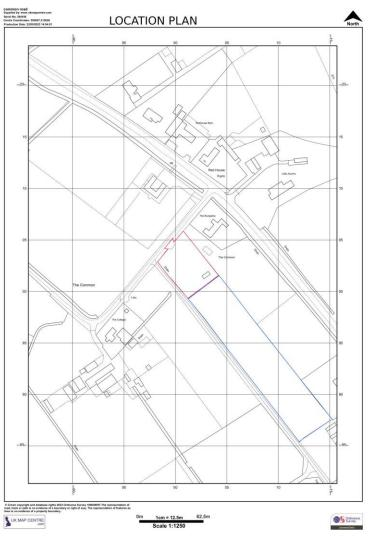




24/01561/F

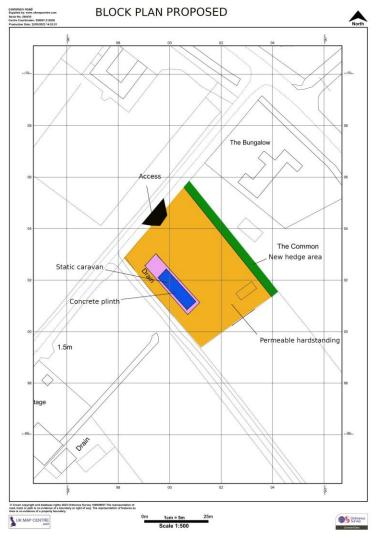


24/01561/F





24/01561/F



























Slide

No.135

